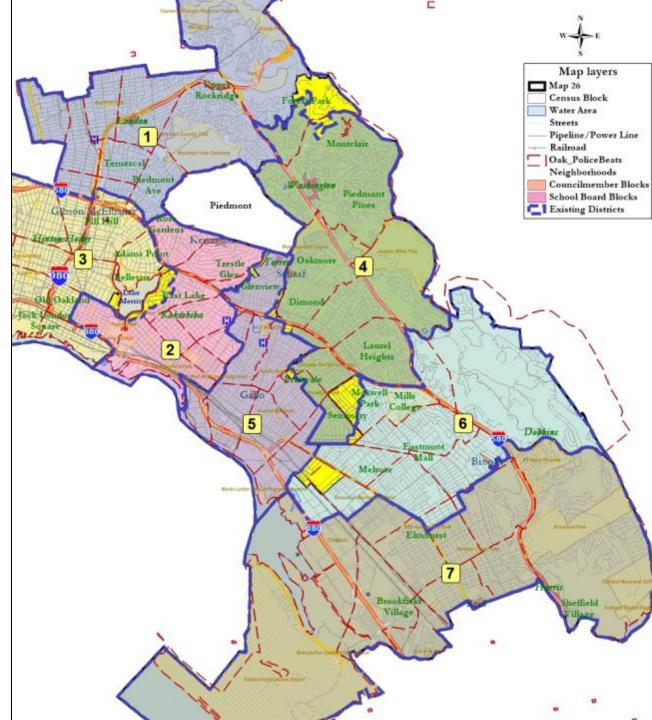


November 19, 2013



Council selected "Map 26" at hearing on 10/29/13

7 changes to current districts

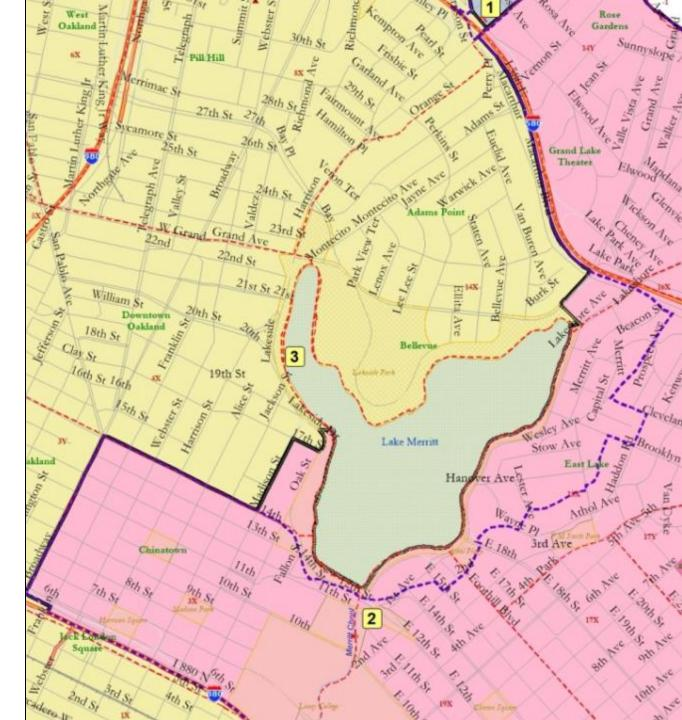




District 3 to District 2:

Lakeshore Ave; East of the Lake; Haddon Hill

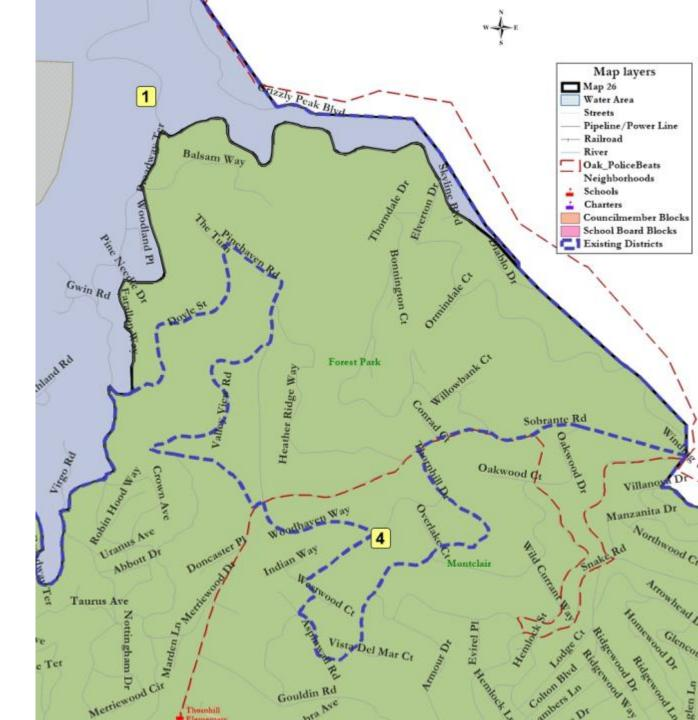
"Gold Coast" from Madison St. to Lakeside Dr.





District 1 to District 4: **Forest Park** (new boundary is **Broadway** Terrace)

4



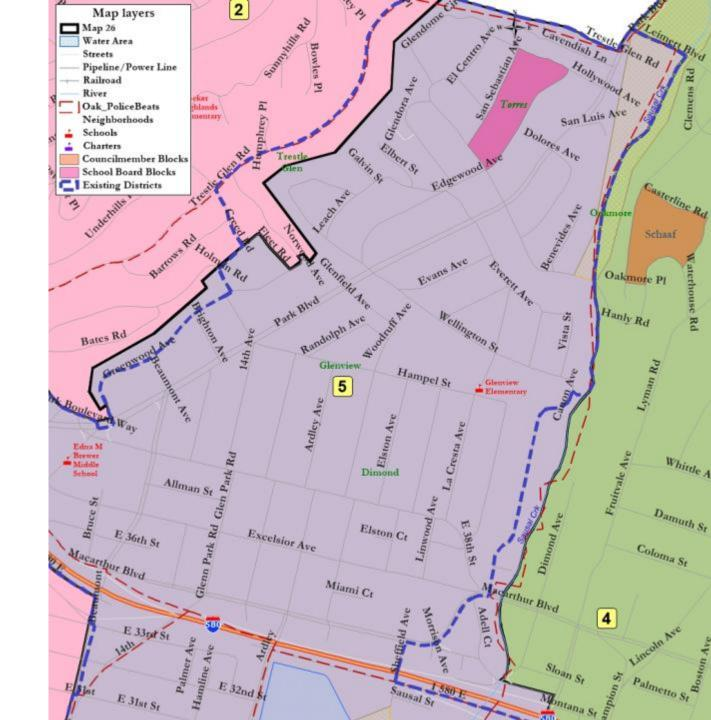


District 5 to District 2: Trestle Glen Rd.

District 2 to District 5: Greenwood Ave

District 4 to District 5: Sausal Creek is new boundary

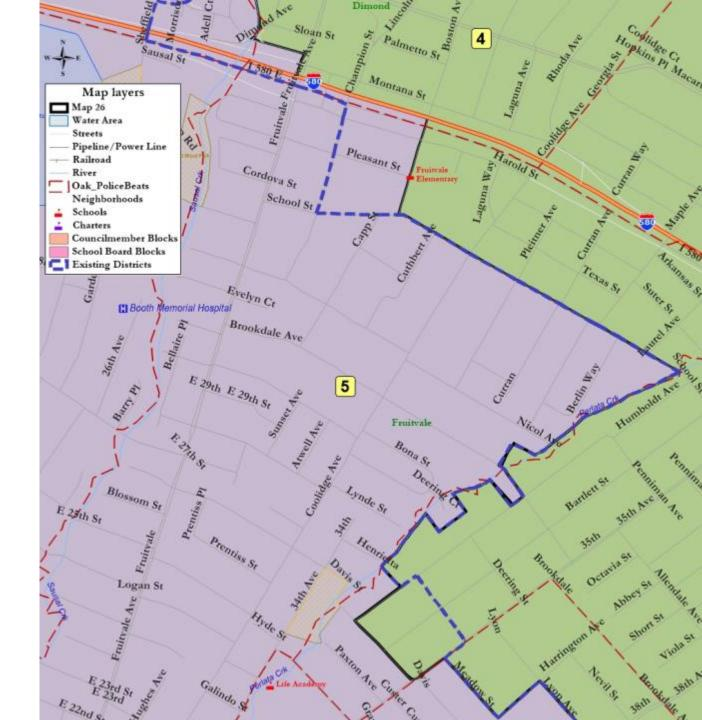
5





District 4 to District 5: border moved from Champion St. to Boston Ave.

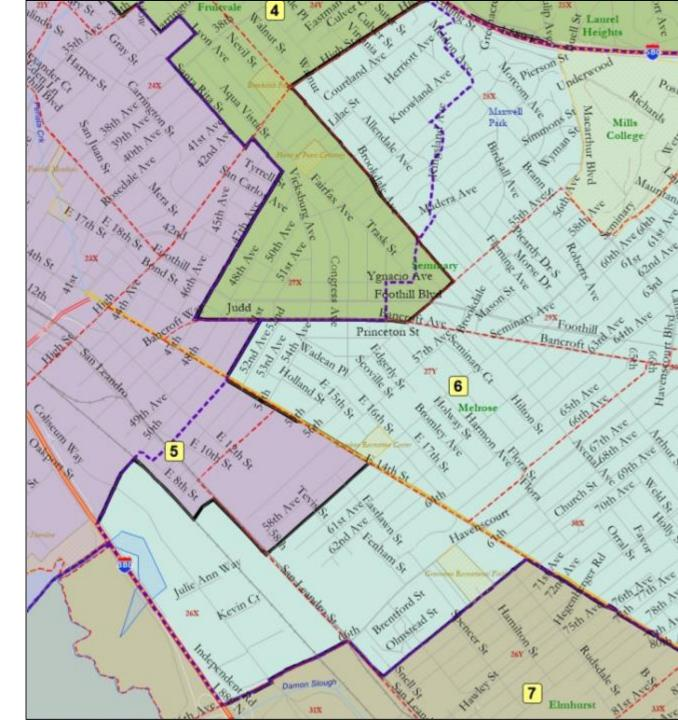
District 5 to District 4: from Lynde St. to Davis St. at 35th Avenue





District 4 to District 6: Maxwell Park into District 6, (from High St. to Kingsland Ave.)

District 6 to District 4: Brookdale Ave. is new boundary (moves Cole St. to 55th Avenue into District 4)





District 6 to District 5: From 51st Ave. to Seminary Ave., between International Blvd. and San Leandro St.

